URBAN SH/FT

Extreme Urban Heat: Opportunities to Mitigate Risks in Cities

August 13, 2024

8:00 - 9:00 CST; 11:00 -12:00 BRT & ART; 19:30 - 20:30 IST

SUPPORTED BY:

LED BY:







IN PARTNERSHIP WITH:













WEBINAR CO-LED BY:







AGENDA


- Welcome and Housekeeping: Eillie Anzilotti, WRI
- Introductory Remarks: The Challenge of Extreme Heat in Cities: Highlighting the UN Secretary General's Call to Action on Extreme Heat and the Global Cooling Pledge: Gulnara Roll, UNEP
- **Presentation**: Using Geospatial Data to Better Understand Urban Heat Hazards and Measure Heat Risks in Cities: Ruth Engel and Saif Shabou, WRI
- Panel Discussion: Interventions to Mitigate Heat Risks Learning from Cities
 - Panelists: Esteban Jaramillo Ruiz, Medellin; Eugenia Kargbo, Freetown; Candes Arendse, Cape Town
 - Moderator: John-Rob Pool, WRI
- **Respondent**: Highlighting Opportunities and Global Efforts to Tackle Extreme Heat in Cities: Eleni Myrivili, UN Habitat & Arsht-Rock
- Closing remarks: Jaya Dhindaw, WRI India



Interpretation

ES: ¡Contamos con interpretación simultánea en español! Haga clic en el icono de "interpretación" en la parte inferior de su pantalla para escuchar el evento en español.


PT: A interpretação em português ao vivo está disponível! Clique no ícone "interpretação" na parte inferior da tela para ouvir o evento em português.





Audience Questions

If you have any questions about the presentations during the event, feel free to enter them into the question and answer box. We will respond to questions entered into the Q&A box throughout the event.





The Challenge of **Extreme Heat in Cities:** Highlighting the UN **Secretary General's** Call to Action on **Extreme Heat and the Global Cooling Pledge**


Gulnara Roll, Head, Cities Unit, UN Environment Programme



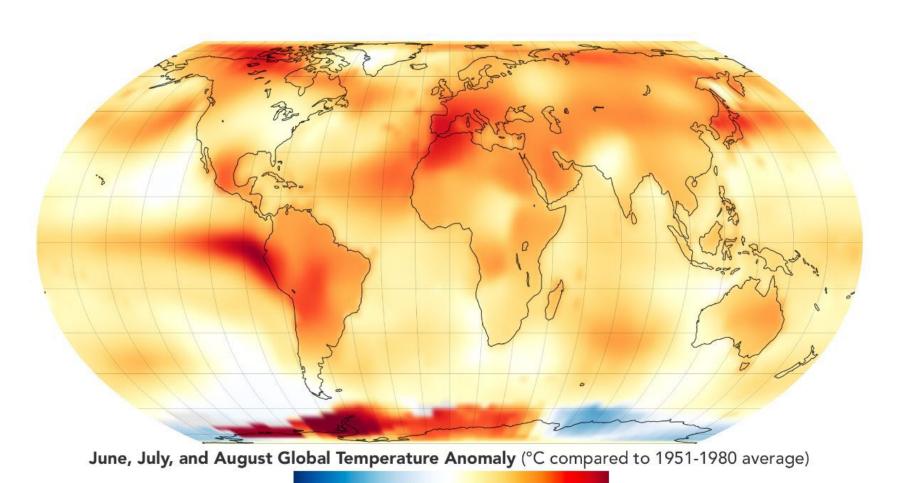


Presentation: Using Geospatial Data to Better Understand Urban Heat Hazards and Measure Heat Risks in Cities

Ruth Engel and Saif Shabou, WRI



EXTREME HEAT IS A GROWING & INEQUITABLE HAZARD



 Heat is the # 1 weatherrelated killer globally

- 2023 was the hottest year in recorded history
- An estimated 250,000
 annual deaths will occur
 from heat by 2050,
 mostly in cities (WHO)



CITIES ARE BUILDING HEAT RESILIENCE

WRI Partnerships to Explore Urban Heat Resilience



















BUT THERE ARE BARRIERS TO ACTION...

Top identified barriers

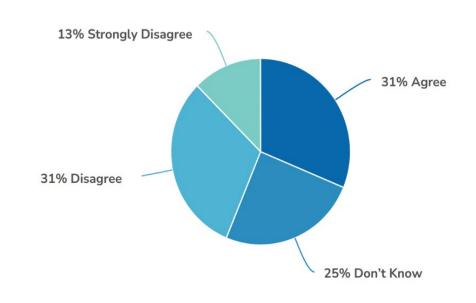
- Political will
- 2 Identifying and prioritizing actions
- 3 Institutional alignment

Item	Overall Rank	Rank Distribution	Score	No. of Rankings
Political will	1		77	17
Identifying and prioritizing actions	2		77	16
Institutional alignment	3		68	17
Finances / Budget	4		64	16
Tracking progress	5		63	16
Technical implementation	6		56	16
Building a narrative	7		54	16
		Lowest Highest Rank Rank		

Data availability

46%

Of urban heat decisionmakers do not have sufficient access to heat related data



Source: WRI survey of urban heat decision-makers

UNDERSTANDING USERS, DECISIONS AND INFORMATION NEEDS

Discovery Interviews City Officials

Urban planning, Climate, Disaster management, environment...

Local context: urban heat agenda, existing initiatives, local data

Users' needs: profiles, responsibilities, heat adaptation journeys

Co-Design process: engagement, pilot cities

Heat Experts

Chief Heat Officers, Smart surface Coalition. Arsht-Rock Center, C40....

Main Insights



Heat **Metrics**







- Heat metric depending on the scale of analysis
- **Thermal Comfort**

- Hyper-local heat data
- Priority data: Shade, surfaces characteristics, urban features, tree cover...
- Data silos: climate, health, urban planning



WHERE: Prioritizing areas for planning cooling infrastructures



WHAT: Scenarios for simulating cooling benefit of different urban interventions









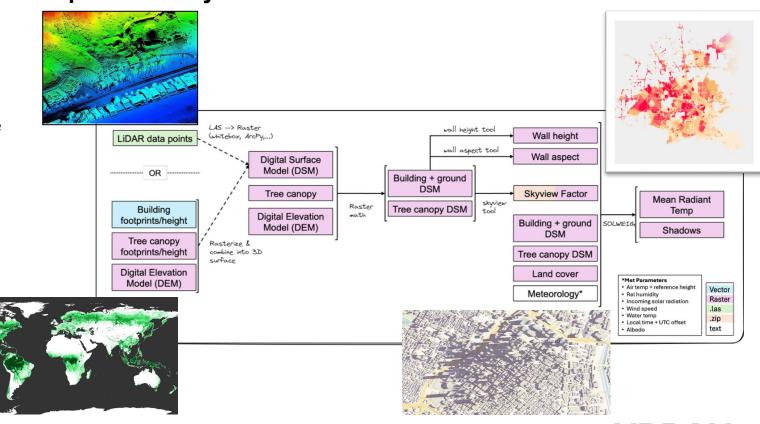
MODELING LOCAL HEAT EXPOSURE

Thermal comfort modeling: hyperlocal heat exposure analysis

We examine thermal comfort using the SOLWEIG physical model, which simulates the local 3D effects of meteorology and urban form.

We use:

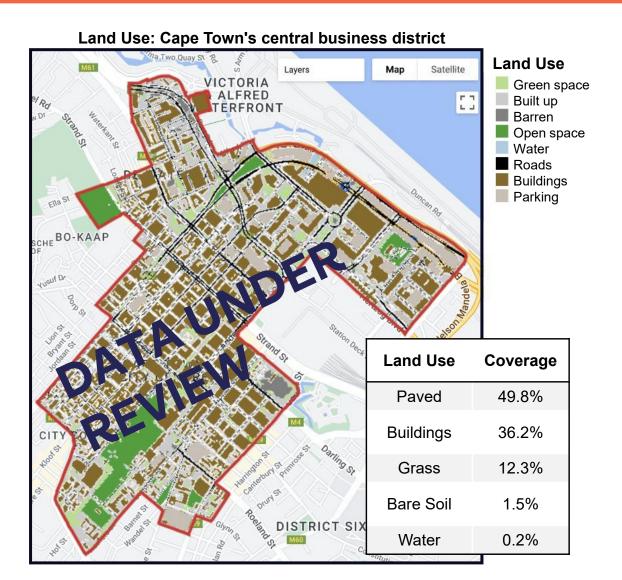
- Ground elevation
- Building height
- Tree height
- Land cover
- Weather



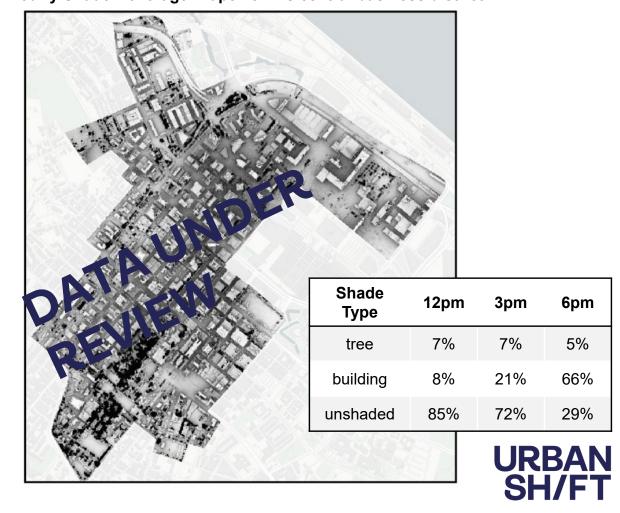
We calculate **thermal comfort** in two indices, as well as **shade** from buildings and trees.



UNDERSTANDING HEAT INFRASTRUCTURE

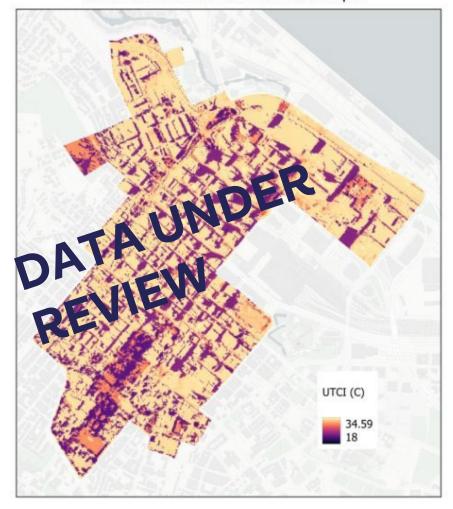


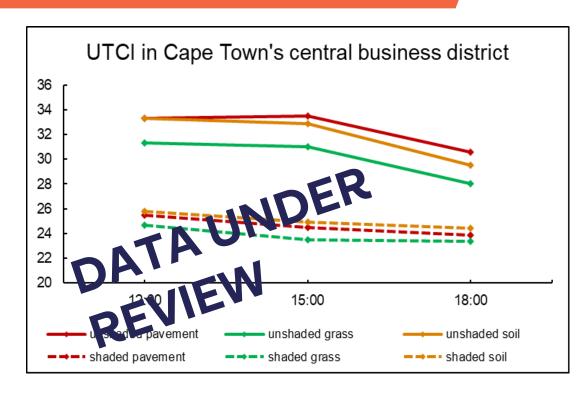
Hourly Shade Coverage: Cape Town's central business district



MODEL THE EFFECTS OF INFRASTRUCTURE ON HEAT EXPOSURE

Universal Thermal Comfort Index: 3pm





Effects of Parks and Shade on Thermal Comfort (3pm)

Land Use & Shade	Mean UTCI	Std Dev UTCI	Max UTCI
Non-Park Shadow	25.623	3.398	34.374
Non-Park Non-Shadow	32.142	2.908	34.758
Park Shadow	24.077	2.327	33.640
Park Non-Shadow	29.485	2.940	34.322



SCENARIO MODELING FOR THERMAL COMFORT




Evaluate intervention scenario



Model infrastructure and heat changes




Map scenario cooling potential





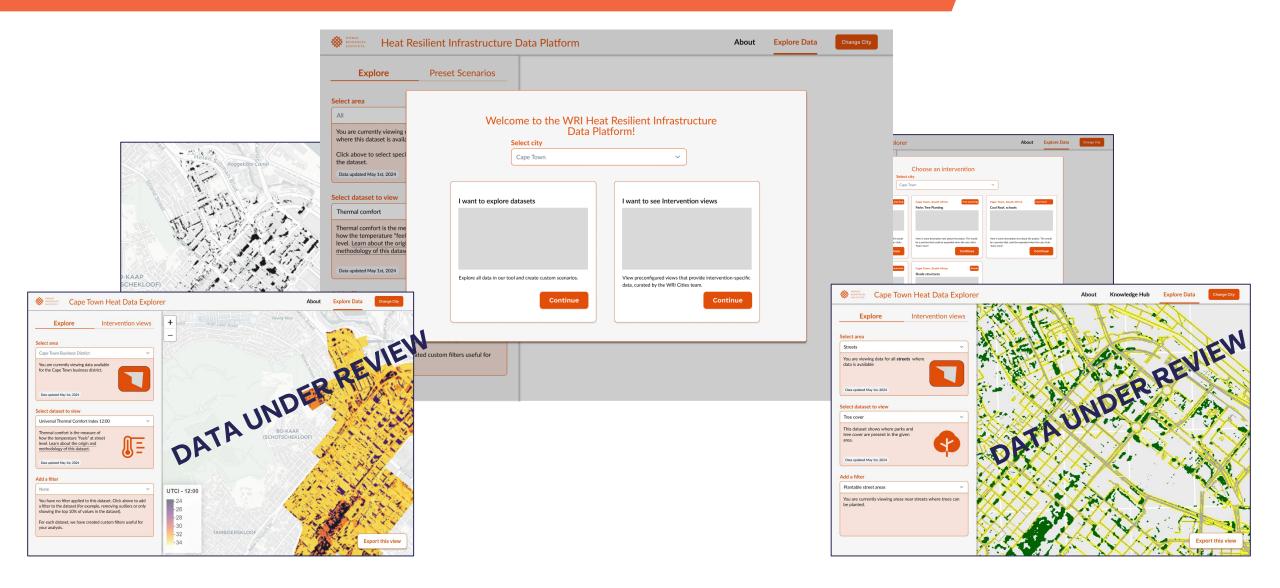








BUILDING HEAT RESILIENT INFRASTRUCTURE DATA PLATFORM



THANK YOU



Schedule a Demo



Get in Touch

Saif.Shabou@wri.org Ruth.Engel@wri.org citiesdata@wri.org

















Panel Discussion: Interventions to Mitigate Heat Risks Learning from Cities



PANEL DISCUSSION



Esteban Jaramillo Ruiz Natural Resources Secretary, Medellín, Colombia



Eugenia Kargbo
Chief Heat
Officer, City of
Freetown, Sierra
Leone



Candes Arendse
Professional
Officer, Climate
Change Planning,
Risk and
Resilience, Cape
Town, South
Africa



John-Rob Pool
Senior Manager,
Nature-Positive
Urban Development
& UrbanShift,
World Resources
Institute



Highlighting Opportunities and Global Efforts to Tackle Extreme Heat in Cities

Eleni Myrivili, Global Chief Heat Officer, UN Habitat & Nonresident Senior Fellow, Arsht-Rock





Closing Remarks

Jaya Dhindaw, Executive Program Director, Sustainable Cities and Director, WRI India Ross Center







Transforming Cities for People and Planet

CITY ACADEMY

Eight free, self-paced courses on critical urban planning themes



Green & Thriving Neighbourhoods



Nature-Based Solutions



Circular Economy



Urban Biodiversity



Integrated Urban Planning




Climate Finance



Accommodating Urban Growth



Integrated Climate Action Planning





Thank you!

- Ruth Engel, WRI: ruth.engel@wri.org
- Saif Shabou, WRI: saif.shabou@wri.org
- John-Rob Pool, WRI: john-rob.pool@wri.org
- Eillie Anzilotti, WRI: eileen.anzilotti@wri.org

